



## Bow Concord I-93 Improvements T-A000(018) 13742

# **Public Hearing**

November 14, 2018





- Introduction
- Project History/Overview
- Project Purpose
- Proposed Project
- Environmental Summary
- Right-of-Way Process
- Project Cost
- Schedule
- Public Testimony
- Close



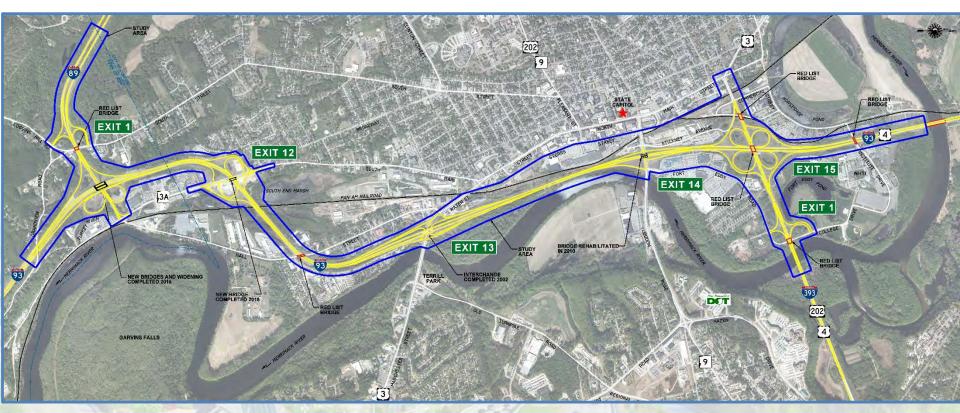








#### **Project Overview**











## Project History / Overview

#### Part A – Planning (2002 - 2008)

- Problem & Goal Statements
- Range of Reasonable Alternatives
- Determine Level of Environmental Document
- Prepare Summary/Classification Report

#### Red List Bridges (2008 - 2016)

- Exit 14 Rehabilitation
- I-93 over I-89 Replacement
- Exit 12 Replacement
- Part B Scoping (2013 2019)
  - Select Preferred Alternative
  - Environmental Documentation (EA)
  - Public Hearing

Part C – Final Design





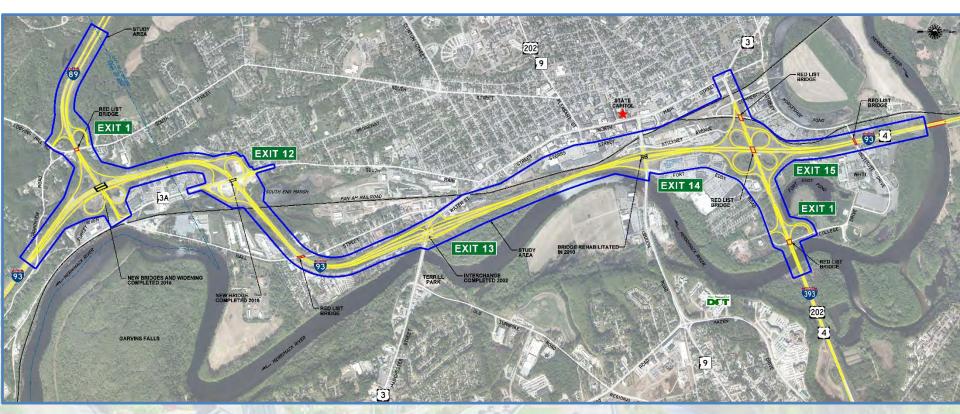
### **Project Purpose**

The purpose of the Interstate 93 Bow-Concord project is to address the existing and future transportation needs for all users of this four-mile segment of I-93, while balancing the needs of the surrounding communities, by providing a safe and efficient transportation corridor for people, goods and services.





#### **Proposed Project**



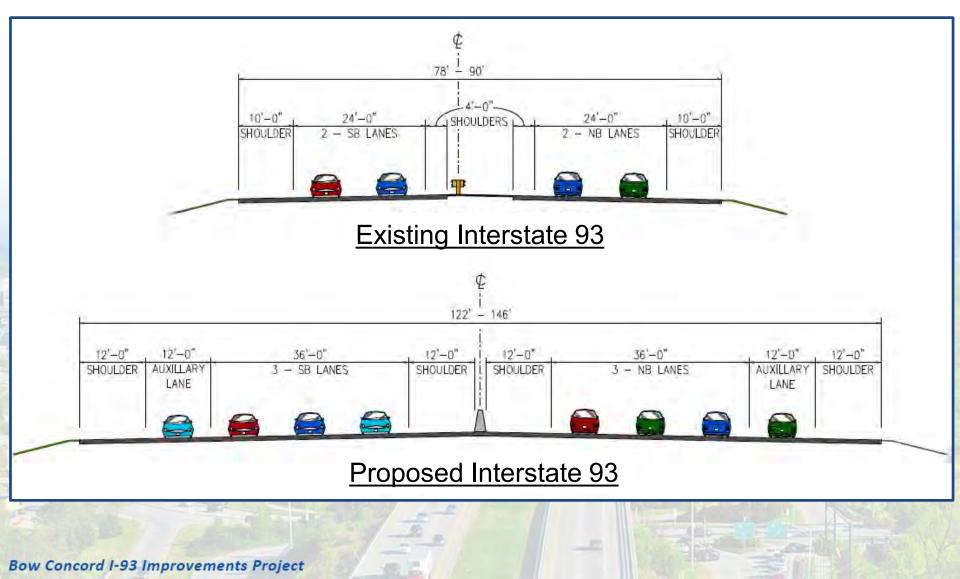








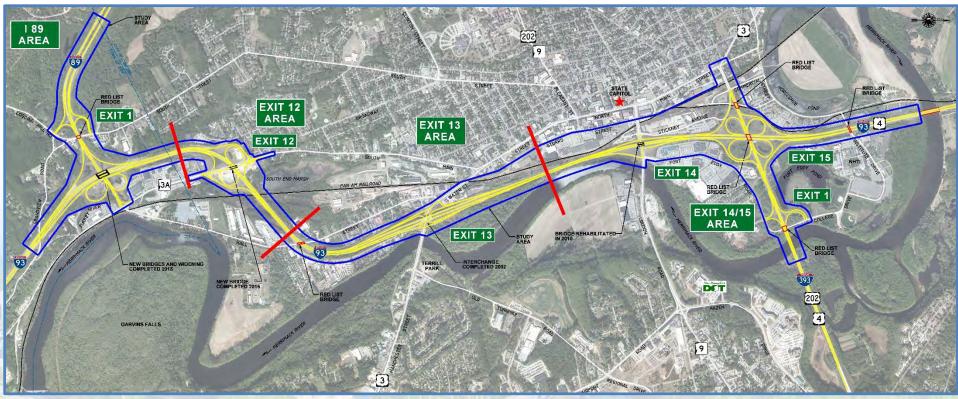
#### **I-93 Typical Sections**







### **Proposed Project**



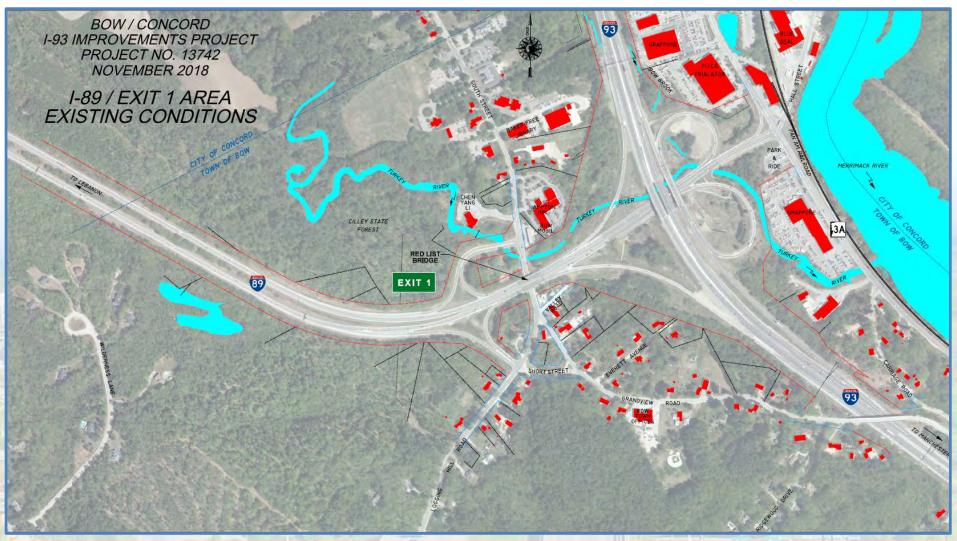
- Red List Bridges
- Geometric Issues
- Operational Issues
- Proposed Improvements

- Access
- Pedestrian/Bicycle Accommodation
- Stormwater Treatment
- Property Impacts





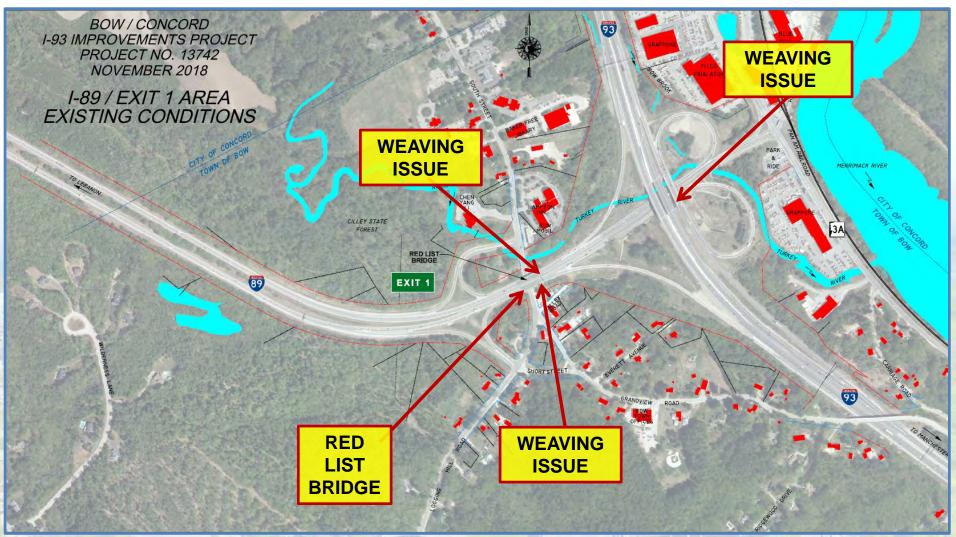
#### I-89 / Exit 1 Area - Existing







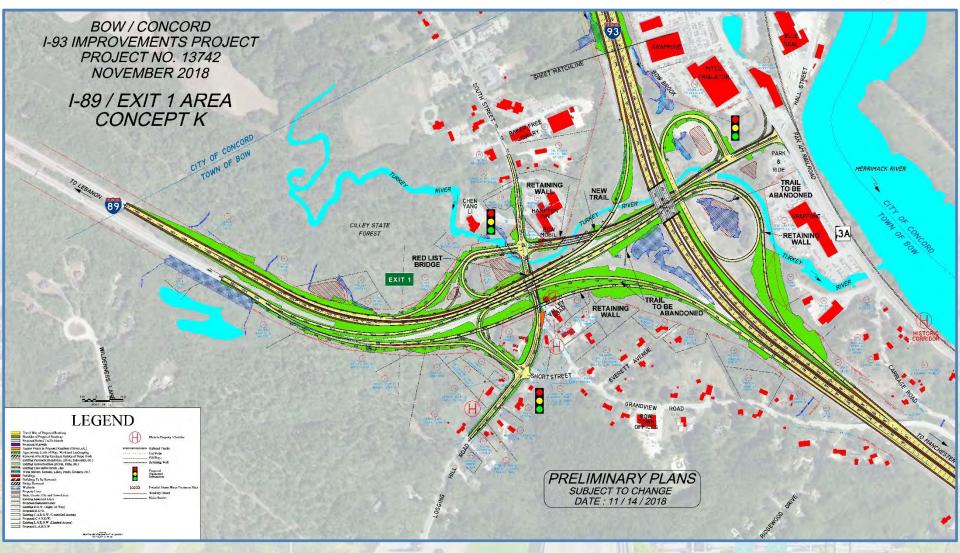
#### I-89 / Exit 1 Area - Existing







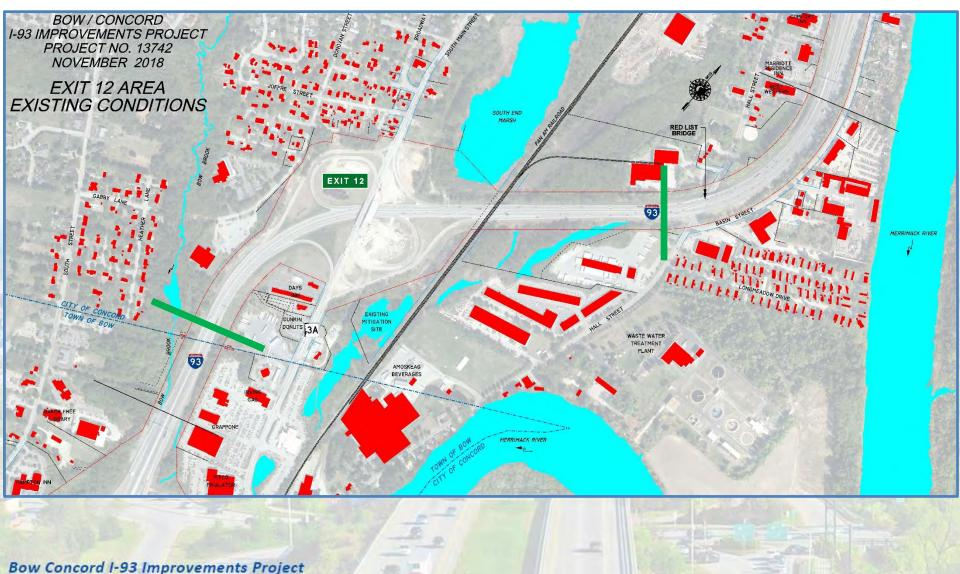
#### I-89 / Exit 1 Area - Proposed







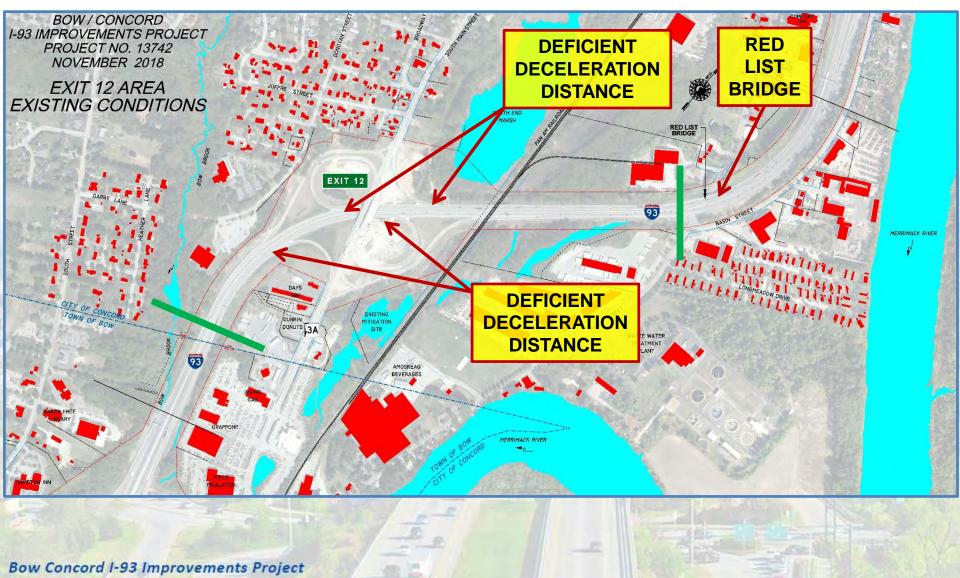
#### Exit 12 Area - Existing







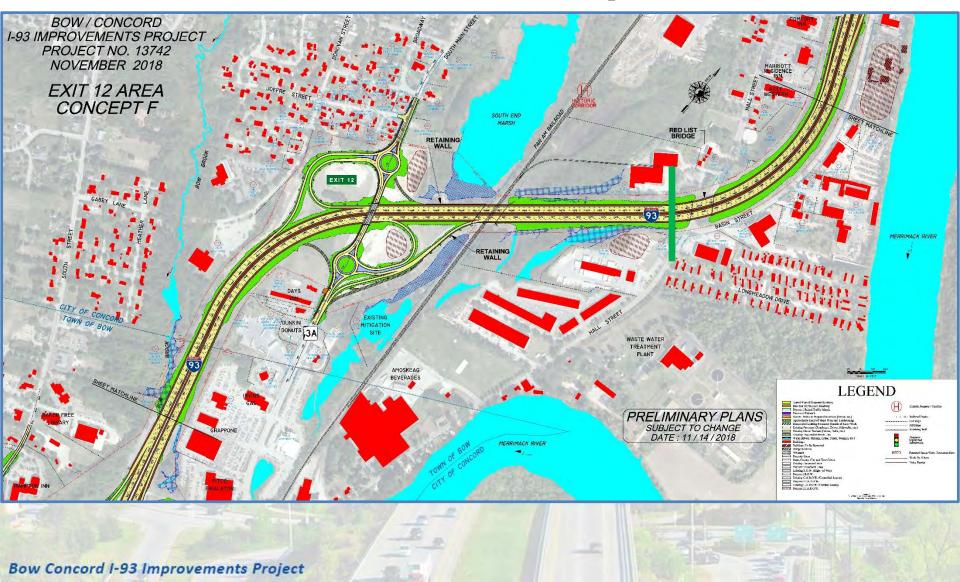
#### Exit 12 Area - Existing







#### Exit 12 Area - Proposed







#### Exit 13 Area - Existing







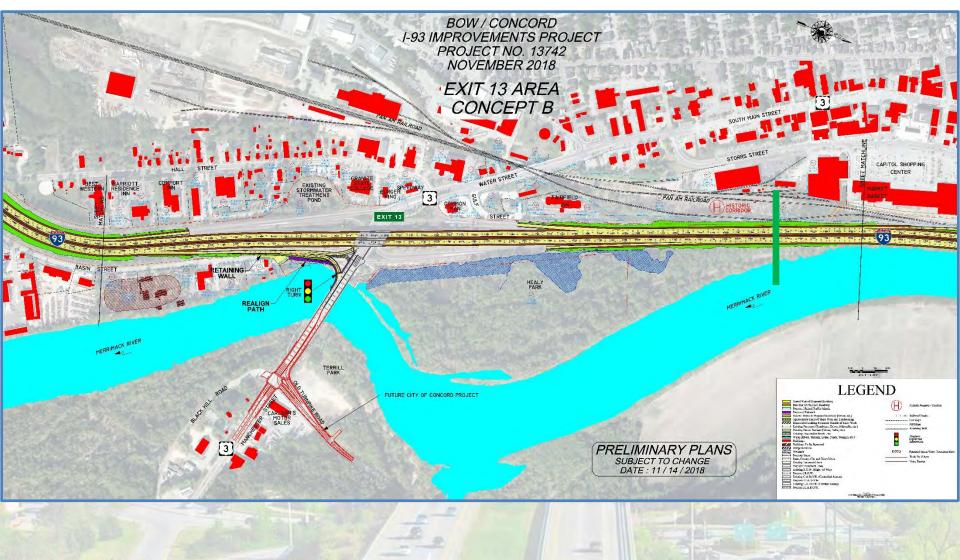
#### Exit 13 Area - Existing







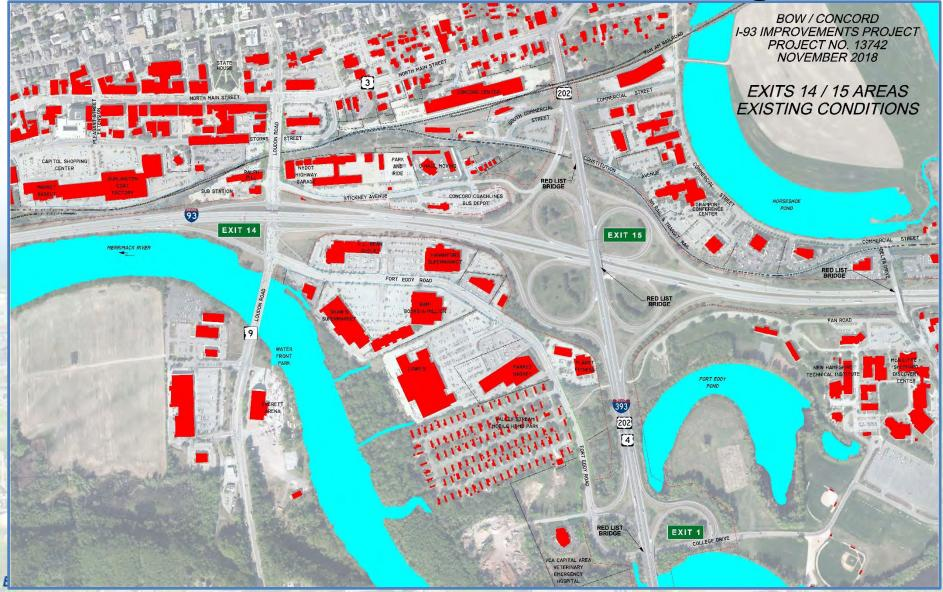
#### Exit 13 Area - Proposed







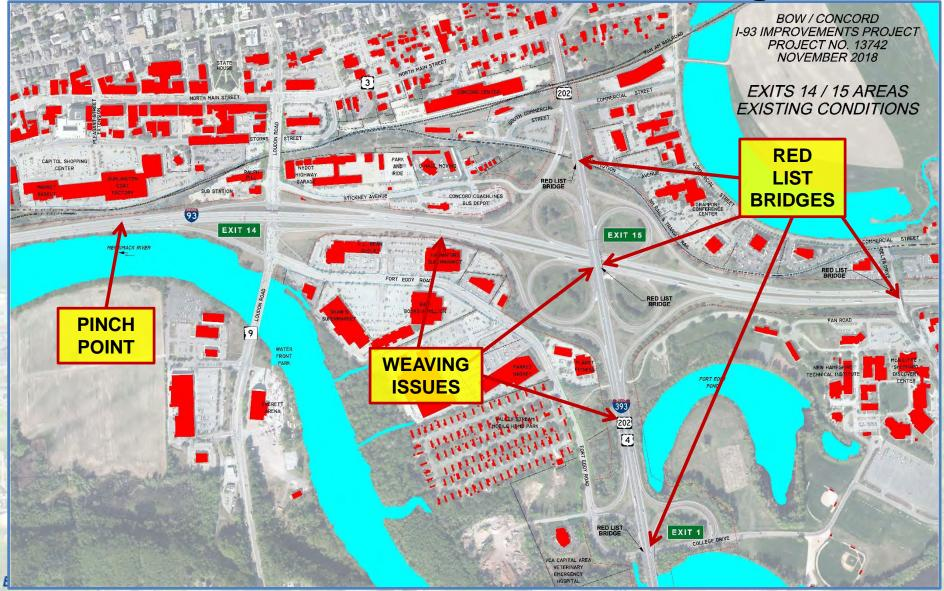
### Exit 14 / 15 Area - Existing







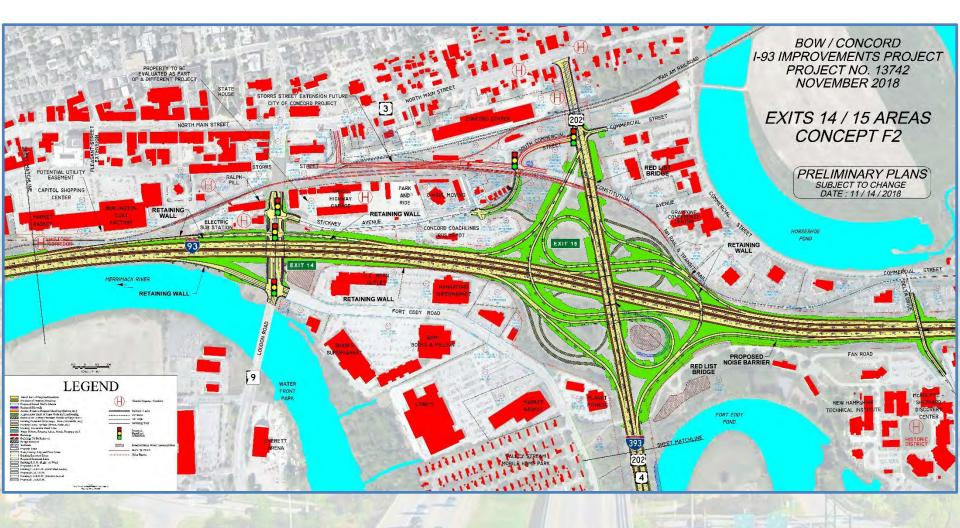
#### Exit 14 / 15 Area - Existing







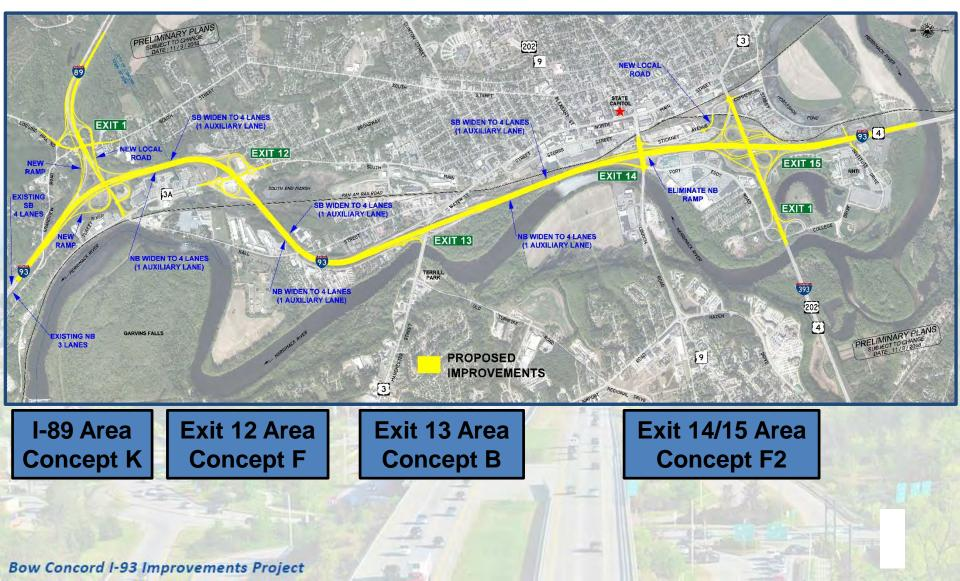
#### Exit 14 / 15 Area - Proposed







#### **Recommended Preferred Alternative**







### **Environmental Summary**

- Air Quality
- Noise
- Property Acquisition
- Conservation Lands
- Wetlands
- Stormwater
- Floodplains

- Cultural Resources
- Section 4(f) Properties
- Listed Species/EFH
- Environmental Justice
- Visual Quality
- Contaminated Sites





#### Right of Way Process





#### PUBLIC PROJECTS AND YOUR PROPERTY

RELOCATION ASSISTANCE & ACQUISITION INFORMATION FOR OWNERS, TENANTS AND BUSINESSES



OCTOBER 2017





**Project Costs** Bow Concord I-93 Improvements Project

**Preferred** Alternative Cost Matrix

(Millions \$)

SEGMENT	Concept	Construction \$	Right-of-Way \$	Engineering and Permitting \$	Mitigation \$	Utility \$	Total Project \$
I-89 Area	К	\$62.0	\$1.16	\$6.20	\$0.62	\$0.00	\$70.0
Exit 12	Ŀ	\$29.5	\$0.09	\$2.95	\$0.30	\$1.00	\$33.9
Exit 13	В	\$34.8	\$0.36	<mark>\$3.4</mark> 8	\$0.35	\$0.00	\$39.0
Exit 14/15	F2	\$111.2	\$0.47	\$11.12	\$1.11	\$1.00	\$125.0
Total		\$237.5	\$2.1	\$23.8	\$2.4	\$2.0	\$267.9
						1	

Bow Concord I-93 Improvements Project

(Assessed Value) (10% of Constr.)

(1% of Constr + any Major Items.)





#### Schedule

- Final Environmental Document Spring 2019
- Final Design / Right of Way Acquisition 2019 to 2023
- Construction Begin 2024 with current funding
- Completion 2033 or sooner







#### **Public Testimony**

#### www.i93bowconcord.com

